Attachment B4

Draft Inventory Sheet - 85-91 Oxford Street, Darlinghurst – Universal

| | | ITEM DE | | | | | |
|---|--|--|---|--|---|---|--|
| Universal | | | | | | | |
| Midnight Sh | ift | | | | | | |
| Built | | | | | | | |
| Commercial | | | | | | | |
| Nightclub | | | | | | | |
| | | | | | | | |
| 85-91 | | | | | | | |
| Oxford Stree | ət | | | | | | |
| Darlinghurst | | | | | Pos | tcode | 2010 |
| City of Sydn | еу | | | | | | |
| Lot 1 DP 81 | 6233 | | | | | | |
| | | rd Street betwe | en Riley a | and Crown St | reets, boun | ided to | the south by |
| Latitude | - | | | Longitude | | | |
| Zone | | Easting | | | Northing | | |
| Private | | | | | | | |
| Nightclub | | | | | | | |
| Predominantly commercial – offices, studios, workshops and retail tenancies | | | | | | | |
| | | | | arlinghurst ar | e significan | t for hi | storical, |
| before and a commercial Oxford Stree of the 1970s operated alr 85-87 Oxfor commission building, wh buildings ha has aestheti architecture of Inter War | after World and busin et as an im s onwards. most contin d Street is ed promin ile 89-91 (ve been e ic significa while the Free Clas | War I, marking ess-orientation portant focus of 85-91 Oxford nuously since 1 associated wite ent twentieth co Dxford Street is xtensively mod nce as a repre- first floor section sical commerco the visual cha | g the shift . The build of LGBTIQ Street is a 978. h jeweller entury arcl associate ified, the f sentative e on of 85-87 ial archited racter of C | following res lings are also A+ commerce rare example and shoema hitects Morro d with archite irst floor sect example of For 7 Oxford Stre cture. These | umption an evidence of ial and soc e of a LGB ker William w & De Put ect A W Wa ion of 89-9 ⁷ ederation F et's façade parts of the | d wide of the o ial acti T night Berkm tron to arden. 1 Oxfo ree Sty is a di | ning to a more development of vity from the end club that has nan, who design the Although the rd Street's facade yle commercial stinctive example |
| | Built Commercial Nightclub 85-91 Oxford Stree Darlinghurst City of Sydn Lot 1 DP 81 Southern sic Arnold Place Latitude Zone Private Nightclub Predominan The pair of t associationa They provid before and a commercial Oxford Stree of the 1970s operated alr 85-87 Oxfor commission building, wh buildings ha has aesthet architecture of Inter War | Commercial Nightclub 85-91 Oxford Street Darlinghurst City of Sydney Lot 1 DP 816233 Southern side of Oxfor Arnold Place. Latitude Zone Private Nightclub Predominantly comme The pair of buildings a associational, aestheti They provide evidence before and after Word commercial and busin Oxford Street as an im of the 1970s onwards. operated almost contin 85-87 Oxford Street is commissioned promin buildings have been et has aesthetic significa architecture while the of Inter War Free Clas | Built Commercial Nightclub 85-91 Oxford Street Darlinghurst City of Sydney Lot 1 DP 816233 Southern side of Oxford Street betwee Arnold Place. Latitude Zone Easting Private Nightclub Predominantly commercial – offices, The pair of buildings at 85-91 Oxford associational, aesthetic and social re They provide evidence of the consoli before and after World War I, marking commercial and business-orientation Oxford Street as an important focus of of the 1970s onwards. 85-91 Oxford aperated almost continuously since 1 85-87 Oxford Street is associated wit commissioned prominent twentieth c building, while 89-91 Oxford Street is buildings have been extensively mod has aesthetic significance as a repre architecture while the first floor sectic of Inter War Free Classical commerc positive contribution to the visual character | Built Commercial Nightclub 85-91 Oxford Street Darlinghurst City of Sydney Lot 1 DP 816233 Southern side of Oxford Street between Riley a Arnold Place. Latitude Zone Easting Private Nightclub Predominantly commercial – offices, studios, w The pair of buildings at 85-91 Oxford Street, Da associational, aesthetic and social reasons. They provide evidence of the consolidation and before and after World War I, marking the shift commercial and business-orientation. The build Oxford Street as an important focus of LGBTIC of the 1970s onwards. 85-91 Oxford Street is a sociated almost continuously since 1978. 85-87 Oxford Street is associated with jeweller commissioned prominent twentieth century arc buildings have been extensively modified, the f has aesthetic significance as a representative of architecture while the first floor section of 85-87 of Inter War Free Classical commercial architect | Built Commercial Nightclub 85-91 Oxford Street Darlinghurst City of Sydney Lot 1 DP 816233 Southern side of Oxford Street between Riley and Crown St Arnold Place. Latitude Longitude Zone Easting Private Nightclub Predominantly commercial – offices, studios, workshops and The pair of buildings at 85-91 Oxford Street, Darlinghurst an associational, aesthetic and social reasons. They provide evidence of the consolidation and developmer before and after World War I, marking the shift following res commercial and business-orientation. The buildings are also Oxford Street as an important focus of LGBTIQA+ commerci of the 1970s onwards. 85-91 Oxford Street is a rare example operated almost continuously since 1978. 85-87 Oxford Street is associated with jeweller and shoema commissioned prominent twentieth century architects Morro building, while 89-91 Oxford Street is associated with archit buildings have been extensively modified, the first floor section has aesthetic significance as a representative example of Fr architecture while the first floor section of 85-87 Oxford Street is associated with archit buildings have been extensively modified, the first floor section flor Street is associated with archit buildings have been extensively modified, the first floor section of 85-87 Oxford Street is associated with archit floor section of 85-87 Oxford Street positive contribution to the visual character of Oxford Street | Built Commercial Nightclub 85-91 Oxford Street Darlinghurst Vightclub Vightclub 85-91 Oxford Street Darlinghurst Vightclub Vightclub Southern side of Oxford Street between Riley and Crown Streets, bour Arnold Place. Latitude Longitude Zone Easting Northing Private Nightclub Predominantly commercial – offices, studios, workshops and retail tena The pair of buildings at 85-91 Oxford Street, Darlinghurst are significan associational, aesthetic and social reasons. They provide evidence of the consolidation and development of Oxford before and after World War I, marking the shift following resumption an commercial and business-orientation. The buildings are also evidence Oxford Street as an important focus of LGBTIQA+ commercial and soci of the 1970s onwards. 85-91 Oxford Street is a rare example of a LGB operated almost continuously since 1978. 85-87 Oxford Street is associated with jeweller and shoemaker William commissioned prominent twentieth century architects Morrow & De Pul building, while 89-91 Oxford Street is associated with architect A W Wz buildings have been extensively modified, the first floor section of 85-87 Oxford Street's façade of Inter War Free Classical commercial architecture. These parts of the posi | Built Commercial Nightclub 85-91 Oxford Street Darlinghurst Postcode City of Sydney Lot 1 DP 816233 Southern side of Oxford Street between Riley and Crown Streets, bounded to Arnold Place. Latitude Longitude Zone Easting Northing Private Nightclub Predominantly commercial – offices, studios, workshops and retail tenancies The pair of buildings at 85-91 Oxford Street, Darlinghurst are significant for hi associational, aesthetic and social reasons. They provide evidence of the consolidation and development of Oxford Street before and after World War I, marking the shift following resumption and wide commercial and business-orientation. The buildings are also evidence of the Oxford Street is a rare example of a LGBT night operated almost continuously since 1978. 85-87 Oxford Street is associated with jeweller and shoemaker William Berkm commissioned prominent twentieth century architects Morrow & De Putron to building, while 89-91 Oxford Street is associated with architect A W Warden buildings have been extensively modified, the first floor section of 89-91 Oxford Street is associated with architect A W Warden buildings have been extensively modified, the first floor section of 89-91 Oxfor has aesthetic significance as a representative example of Federation Free St has a sociated with architect A W Warden buildings have been extensively modified |

| Level of Significance | State | Local 🖂 |
|--------------------------|-------|---------|

| | DESCRIPTION |
|----------------------|---|
| Designer | 85-87 Oxford Street: architects Morrow & De Putron |
| | 89-91 Oxford Street: Alfred William Warden |
| Builder/ maker | 85-87 Oxford Street: B A Pickersgill |
| Physical Description | 85-87 Oxford Street is a two storey commercial building. The building has been extensively modified internally and externally but the first floor section of its Oxford Street façade is substantially intact. It was designed in the Inter War Free Classical style, which was prevalent during the 1920s and applied to a wide range of institutional, public and commercial buildings. The façade is constructed of brick, with a concrete cornice below the parapet, moulded cement ornament and glazed ceramic tiles in panels above window openings and surrounds to window bays. The sills and spandrel below the windows are lined with cement render. This part of the building is particularly distinguished by its distinctive geometric moulded decorative elements. |
| | Brick and cement section of the facade have been painted while the original appearance of tiles has been maintained. Original double hung windows have been replaced. Shopfronts have been complete renewed. The rear of the building |
| | 89-91 Oxford Street was designed as a building containing two shops with flats above. The building has been extensively modified internally and externally but the first floor section of its Oxford Street façade is quite intact. It was designed in the Federation Free Style, which was commonly used for public and commercial buildings during the first two decades of the twentieth century. The use of two contrasting materials, in this case glazed ceramic tiles and cement render, is characteristic of the style. The cement render has been inscribed with fine horizontal and vertical lines to resemble stone masonry. |
| | The rear of the buildings, aligned with Arnold Place, have little architectural character. The rear of 85-87 Oxford Street is constructed of brick, the surfaces of which are painted. Window openings have been covered over. At street level there are two wide openings with roller shutters, between which is a door opening. The rear of 89-91 Oxford Street consists of a ground floor level constructed of stone with wide horizontal boards above the head level of the centrally placed door opening. The first floor is set back from the street, its elevation also covered with wide horizonal boards. The side of the building that is visible from Arnold Place appears to have been constructed from stone though this may be cement render inscribed with course lines to resemble ashlar construction. |
| | |

DRAFT HERITAGE DATA FORM For City of Sydney Council

| Physical condition and Archaeological potential | | e in good conditi potential has not | | | | |
|--|--|---|--|--|--|-------------------------------|
| Construction years | Start year | 89-91: 1914 85-87: 1920 | Finish year | | Circa | |
| Modifications and dates | 85-87 Oxford Sf alterations alterations alterations alterations mechanica fire stair (b) use ground alterations new shop file new fire stait expansion 232/97). 89-91 Oxford Sf alterations change of conversion (developm) | clude the followin reet to shop (building (building applica ses as shoe store (building applica is as shoe store (building application d ventilation (building application d floor for sale of to restaurant (building applit of nightclub into reet to 89 Oxford Streat to shopfront (building applit case (building applit))))))))))))))))))))))))))))))))))) | and offices (develo tion 288/70). ding application 100 n 619/75). take-away food (dev ilding application 68 ont (building applicat cation 196/84). the rear section of th eet (building applicat cation 261/37, Mo lding application 102 f clothing (developm hop for sale of Mand the estate of W Berk st floor for W Berk | a). pment application 4/70). velopment application 1/82). ion 1140/83). he of ground floor tion 465/26, Morroo 4/31, Morrow & Godon ard 21/50). ient application 14. chester goods (device a structure of the structure of th | tion 1170/80). (building application w & Gordon arc ordon architect). chitect). 3/72). velopment applic lication 537/76). ding application 19/70). 5). | hitect). cation 135/78, |
| Further comments | based on inform buildings. Inven available. Furthe proposals for he and Conservatio | nation available, a tory sheets are c er research is alw eritage items and on Management I | I be regarded as a g and often do not incl onstantly updated by vays recommended is necessary in prep Plans, so that the sig elopment application | ude the social hist y the City as further as part of preparar paration of Heritag gnificance of herita | ory of sites and er information be tion of developm e Impact Assess | ecomes nent sments |

DRAFT HERITAGE DATA FORM For City of Sydney Council

| HISTORY | |
|------------------|--|
| Historical notes | The buildings at 85-91 Oxford Street were constructed on land originally granted to Alexander Donaldson on 26 August 1795. Donaldson's land became one of a number that became part of Edward Riley's large estate extending across Surry Hills and Woolloomooloo. When the Riley Estate was subdivided in the first half of the 1840s the site of 85-91 Oxford Street was contained within Lot F2 of the Estate. Development across the Riley Estate consolidated rapidly after the sale of allotments within the subdivision. By the mid-1850s buildings had been constructed on 85-91 Oxford Street, apparently two storey brick buildings with shingled roofs occupied in part by shops. |
| | The following property owners are noted in City of Sydney assessment records: |
| | 1877: 85 Oxford Street - P Carroll; 87-91 Oxford Street - J Woods. 1880: 85-87 Oxford Street - Woods Estate, 89 Oxford Street - Mr Roberts; 91 Oxford Street - Daniel Holborrow. 1882: 85-87 Oxford Street - Wood; 89-91 Oxford Street - Roberts. 1891: 85-87 Oxford Street: Alf Wood; 89 Oxford Street: W C Roberts; 91 Oxford Street: Riley Bros (likely to have been a tenant). 1896: 85 Oxford Street - Alfred Wood; 87 Oxford Street - Jane Williams; 89 Oxford Street - H E Roberts; 91 Oxford Street - Daniel Holborrow. Daniel Holborrow died in January 1896. 1901: 85 Oxford Street - Alfred Wood; 87 Oxford Street - Jane Williams; 89 Oxford Street - H E Roberts; 91 Oxford Street - Daniel Holborrow (estate). 1907: 85-87 Oxford Street - William Osborne; 89-91 Oxford Street - David Henry Smart. William Osborne, a draper, is understood to have acquired 85-87 Oxford Street in 1906. After he died the property passed to his widow Sarah in 1909, who transferred the property title to David Henry Smart. 1911: 85-91 Oxford Street - David Henry Smart. 1921: 85-91 Oxford Street - Estate of David Henry Smart. David Smart died around the end of April 1912. 1921: 85-91 Oxford Street - jeweller and shoemaker William Berkman. 1931: 85-91 Oxford Street - William Berkman. 1931: 85-91 Oxford Street - William Berkman. |
| | The building at 89-91 Oxford Street was designed by prominent soldier, military engineer and architect Alfred William Warden (1868-1955) for David Smart. He lodged a building application with the City Council on December 8, 1913. The building consisted of a pair of shops on the ground floor with residential accommodation on the first floor. Warden called for tenders at the end of March 1914. The successful contractor has not been ascertained. |
| | Warden was articled to the architectural firm of Gustavus Alphonse Morrell & John E Kemp around 1887. For the next five years he studied part-time at Sydney Technical College and attended architecture lectures in the engineering faculty of the University of Sydney. In 1893 he toured the world before commencing practice as an architect in 1895. In 1894, Warden joined the Field Companies NSW Engineers as a second Lieutenant and retired in June 1922 after 28 years' service as a colonel. On the outbreak of war in 1914 he was mobilised as Staff-Officer of Engineers and served until the end of 1919. In 1923, Warden was appointed a member of the Newington College Council and served in that capacity until 1948. During this period of 25 years, he was actively involved in the development of the college's buildings and grounds. |
| | The building at 85-87 Oxford Street was designed by architects Morrow & De Putron. A building application was lodged with the City Council on March 11, 1920. The building, which contained a ground floor shop and first floor showroom, was commissioned by jeweller and shoemaker William Berkman, whose business occupied the premises until the late 1970s. |

For City of Sydney Council

| ļ | | |
|---|---|--|
| | Morrow & De Putron was formed when architects David Morrow (1871-1935) and William de Putron (1873-1946 entered into partnership in October 1909. The two had worked together at the beginning of the 1890s but the partnership was dissolved as a result of the 1890s depression. The practice designed numerous buildings for major Sydney retailing concerns such as Anthony Hordern & Sons, Snows, Fays, Mick Simmons and Grace Bros. Morrow's nephew, Percy Gordon, became a partner in the practice in 1922. De Putron retired in 1925 and it continued to trade as Morrow & Gordon for several decades. Significant buildings by Morrow & Gordon include the Grace Building (1930) and AWA Building (1939, in association with Robertson & Marks. Morrow & De Putron also designed an ark in memory of the Berkman's daughter for the new Synagogue in Georgina Street, Newtown in 1919. They also designed a reading desk for the synagogue. The building was designed by Morrow & De Putron and was dedicated for worship in August 1919. | |
| | 89-91 Oxford Street housed several small businesses in the years following completion. 89 Oxford Street was occupied by confectioners from the 1910s to the 1930s and 91 Oxford Street was occupied by a branch of William Berkman's business from 1920. It remained there for several decades. From 1923, 85-87 Oxford Street was occupied by Fay's Shoe Store, which occupied the building for several decades. William Berkman died in March 1942. The buildings passed into the jurisdiction of the trustees of his estate. | |
| | Between 1970 and 1978 the first floor of 85-91 Oxford Street was occupied by a restaurant called Amado's Spanish Fiesta. Tropicana opened in 85 Oxford Street in August 1978. Tropicana was a licensed restaurant and men's disco. Club 85, a "man's disco" opened in the premises during August 1980. It is understood to have occupied the first floors of 85-91 Oxford Street. The club was damaged by fire on 21 October 1980, though it reopened shortly after on 7 November 1980 as the Midnight Shift, also advertised as a "Disco for guys." It operated seven days from 10pm till late. | |
| | The buildings remained the property of the Estate of W Berkman in the mid-1980s. | |
| | The Midnight Shift was granted a hotel licence in December 1986, thus allowing the ground floor of the building to open as a bar. | |
| | 85-91 Oxford Street was sold in 1992 then changed hands again in 1994. For several years the property was owned by Ogen Nominees. The buildings were subsequently sold in November 2008 to Arunta Investments, which two years later took over the Midnight Shift. The adjacent property at 93 Oxford Street was sold in 2008 with a lease to Midnight Shift. | |
| | The Midnight Shift continued operating until closing on 1 October 2017, in response to declining trade associated with lockout laws. In July 2018 the establishment was purchased by Universal Hotels. After refurbishment the nightclub reopened as Universal on 28 September 2018. The establishment now includes space in 93-95 Oxford Street. | |
| | | |

| | THEMES | |
|--|-----------------------------|--|
| National historical theme | State historical theme | Local theme |
| 3. Developing local, regional and national economies | Commerce | Activities relating to buying, selling and exchanging goods and services |
| 4. Building settlements, towns and cities | Towns, suburbs and villages | Activities associated with creating, planning and managing urban functions, landscapes and lifestyles in towns, suburbs and villages |
| 8. Developing Australia's cultural life | Leisure 633 | Activities associated with recreation and relaxation |

DRAFT HERITAGE DATA FORM For City of Sydney Council

| | APPLICATION OF CRITERIA |
|--|--|
| Historical significance SHR criteria (a) | 85-91 Oxford Street, particularly the first floor sections of their facades, provide evidence of the consolidation and development of the street in the years before and after World War I. The use of the sites for retailing and commercial activity reflects the shift in activity in Oxford Street following resumption and widening during the 1910s from a street of small businesses with residences above to a more commercial and business-oriented street. |
| | As Tropicana, then Midnight Shift and now Universal, the buildings are important evidence of the development of Oxford Street as an important focus of LGBTIQA+ commercial and social activity from 1978 onwards. |
| | 85-91 Oxford Street meets Criterion A at a local level. |
| Historical association significance SHR criteria | 85-87 Oxford Street is associated with the prominent architectural firm of Morrow & De Putron Morrow & De Putron (later Morrow & Gordon) were responsible for most of the building works on Grace Brothers Broadway, As Morrow and Gordon the firm is known for the Grace Building in York Street (1930). |
| (b) | 85-87 Oxford Street is associated with William Berkman , a jeweller and shoe maker who was prominent within the Jewish community at Newtown and who commissioned Morrow & De Putron to design the building. |
| | 89-91 Oxford Street is associated with architect A W Warden, a little-known Sydney architect in practice between 1895 and 1948. |
| | 85-91 Oxford Street meets Criterion B at a local level. |
| Aesthetic significance SHR criteria (c) | The buildings at 85-91 Oxford Street have been extensively modified internally and externally. However, the first floor section of 89-91 Oxford Street's facade has aesthetic significance as an example of Federation Free Style commercial architecture while the first floor section of 85-87 Oxford Street's façade is a distinctive example of Inter War Free Classical commercial architecture. These parts of the buildings make a positive contribution to the visual character of Oxford Street. |
| | 85-91 Oxford Street meets Criterion C at a local level. |
| Social significance SHR criteria (d) | The buildings at 85-91 Oxford Street have been associated with Sydney's LGBTIQA+ community, particularly the gay male section, since the opening of Tropicana in 1978. The place achieved greater prominence when it re-opened as the Midnight Shift, which traded from 1980 to 2017. After a short hiatus it reopened as Universal in 2018 and continues to trade under that name. |
| | 85-91 Oxford Street meets Criterion D at a local level. |
| Technical/Research significance SHR criteria (e) | When completed 85-87 and 89-91 Oxford Street were very representative in terms of construction and the buildings have undergone a substantial amount of change. It is very unlikely that the buildings will have technical or research significance. |
| | 85-91 Oxford Street does not meet Criterion E. |
| Rarity SHR criteria (f) | 85-91 Oxford Street are not rare examples commercial buildings erected during the second and third decades of the twentieth century. |
| | The pair of buildings at 85-91 Oxford Street is a rare example of a LGBT nightclub that has operated almost continuously since 1978. |
| | 85-91 Oxford Street meets Criterion F at a local level. |

| Representativeness SHR criteria (g) | The upper sections of the facades of 85-91 Oxford Street are representative of suburban commercial architecture constructed during the second and third decades of the twentieth century in Sydney. |
|--|---|
| | 85-91 Oxford Street meets Criterion G at a local level. |
| Integrity | The buildings have been subjected to various modifications and generally have not retained a high level of integrity, apart from the first floor sections of the Oxford Street facades. |

| HERITAGE LISTINGS | | | |
|--------------------|--|--|--|
| Heritage listing/s | Oxford Street Heritage Conservation Area, Item C17, Sydney Local Environmental Plan 2012 | | |
| | | | |
| | | | |
| | | | |

| | INFORMATION SOURCES | | | |
|------------|------------------------------|--|---------------|--|
| Туре | Author/Client | Title | Year | Repository |
| Electronic | | "Alfred Warden" | 2022 | https://en.wikipedia.org/wiki/Alfred_Warden |
| Written | | City of Sydney Assessment books | 1877- 1948 | City of Sydney Archives |
| Written | | Certificate of Title Volume 1592 Folio 222 | 1905 | NSW Land Registry Services Historical Land Records Viewer at https://hlrv.nswlrs.com.au/ |
| Written | | Sands directory | 1911- 1932 | City of Sydney Archives at https://archives.cityofsydney.nsw.gov.au/ |
| Written | | Wises New South Wales Post Office Directory | 1950 | National Library of Australia at https://nla.gov.au/nla.obj- 652609917/view?partId=nla.obj-652829448 |
| Written | Sue Rosen & Associates | Heritage Impact Statement, 85-95 Oxford Street, Darlinghurst | 2021 | Private library |
| Written | Roy Lumby | "Morrow & Gordon" in Encyclopedia of Australian Architecture | 2012 | Private library |
| Drawn | Alfred Warden | Building application drawing 911/13 | 1913 | City of Sydney Archives |
| Drawn | Morrow & De Putron | Building application drawing 161/20 | 1920 | City of Sydney Archives |
| Written | | | | |

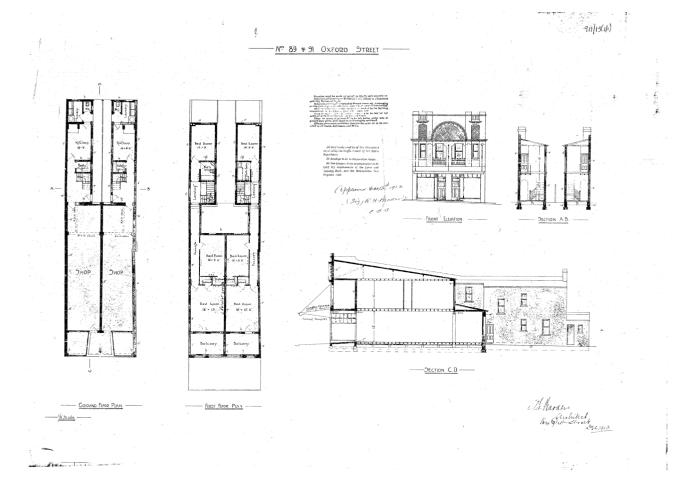
| | RECOMMENDATIONS |
|-----------------|--|
| Recommendations | The property at 85-91 Oxford Street, Darlinghurst should be listed as a local heritage item in Schedule 5 of Sydney Local Environment Plan 2012. |
| | The following actions are recommended: |
| | • The first floor sections of the buildings' Oxford Street façades should be retained and conserved. Owners should be encouraged to regain the original appearance of these sections of the facades. This will improve the buildings' contribution to the Oxford Street Heritage Conservation Area. |
| | All conservation, adaptive reuse and new works should be undertaken in accordance with the Australia ICOMOS Charter for Places of Cultural Significance (The Burra Charter). |
| | • Surviving original and early elements, structure, walls and finishes should be retained and conserved in any future development. |
| | The buildings have potential for adaptive reuse because of the amount of change that has taken place internally. Maintaining existing uses are considered appropriate. New walls should not obstruct windows. |
| | Suspended ceilings should not obstruct window heads. |
| | Future applied finishes to the façade should be based on an analysis and understanding of the original schemes, but, or of colour schemes typical of the 1880s. If upper storey additions are considered, they should be set back from the façade so that its integrity, independent identity, and significant role as a legible and discrete element in the streetscape are maintained. Setbacks consistent with those set out in Section 5.1.2.1 of the Sydney Development Control Plan 2012 would be appropriate |
| | Relocate air conditioning condensers on awning to a different location so that they are not visually intrusive. |

| SOURCE OF THIS INFORMATION | | | | | | | |
|----------------------------|---|------|------------|--|--|--|--|
| Name of study or report | Oxford Street LGBTIQA+ Heritage Study. City of Sydney Local Year of study or report | | | | | | |
| Item number in | N/A | | | | | | |
| study or report | | | | | | | |
| Author of | Tanner Kibble Denton Architects Pty Ltd. | | | | | | |
| study or report | | | | | | | |
| Inspected by | External inspection by TKD Architects. | | | | | | |
| NSW Heritage | Yes 🖂 | | No | | | | |
| Manual | res 🖂 | | | | | | |
| guidelines used? | | | | | | | |
| This form completed by | Roy Lumby | Date | April 2023 | | | | |

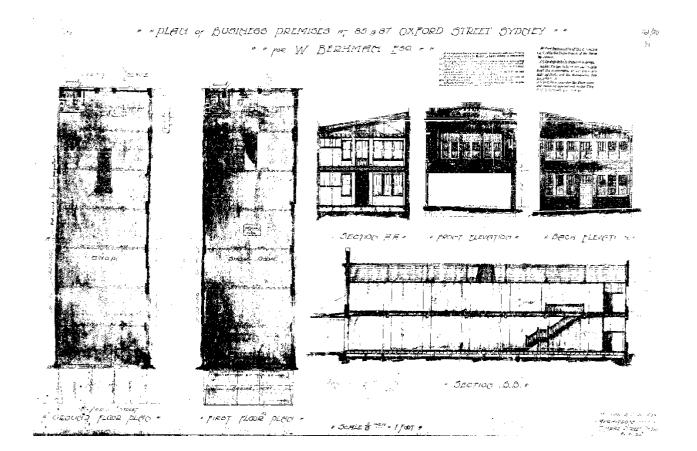
| IMAGES – 1 per page | | | | | | | | |
|--|------|----------|----------------|---------------------------|----------------|--|--|--|
| Image captionBuildings at 85-87 Oxford Street prior to demolition, photographed on 10 April 1920 (City of Sydney Archives NSCA CRS 51, Demolition Books, 1900-1949) | | | | | | | | |
| Image year | 1920 | Image by | City of Sydney | Image copyright holder | City of Sydney | | | |



| IMAGES – 1 per page | | | | | | | | |
|--|------|----------|--------------------------|---------------------------|----------------|--|--|--|
| Image caption Architectural drawing for the redevelopment of 89-91 Oxford Street lodged with the City Council on 8 December 8, 1913 (City of Sydney Archives Building Application 911/13). | | | | | | | | |
| Image year | 1913 | Image by | Alfred William Warden | Image copyright holder | City of Sydney | | | |



| IMAGES – 1 per page | | | | | | | | |
|---------------------|------|----------|---|---|----------------|--|--|--|
| Image caption | | | elopment of 85-87 C rchives Building App | Oxford Street lodged Ilication 161/20) | with the City | | | |
| Image year | 1920 | Image by | Morrow & De Putron | Image copyright holder | City of Sydney | | | |



| IMAGES – 1 per page | | | | | | | | |
|---------------------|-----------------------------------|----------|-------------------------|------------------------|----------------------|--|--|--|
| Image caption | Portion of a pho of NSW ON30/B | | ie facades of 85-87 | and 89-91 Oxford St | reet. (State Library | | | |
| Image year | Circa 1937 | Image by | Arthur Ernest Foster | Image copyright holder | TKD Architects | | | |



| IMAGES – 1 per page | | | | | | | | |
|---|------|----------|------------------------------------|---------------------------|----------------|--|--|--|
| Image captionFootprint of 85-91 Oxford Street at the end of the 1940s (City of Sydney Archives: City of Sydney - Aerial Photographic Survey, 1949: Image 34) | | | | | | | | |
| Image year | 1949 | Image by | City of Sydney with TKD overlay | Image copyright holder | City of Sydney | | | |




| IMAGES – 1 per page | | | | | | | | |
|--|------|----------|--|---------------------------|----------------|--|--|--|
| Image caption Detail from a 1950s photograph showing the first floor components of the facades at 85-91 Oxford Street (City of Sydney Archives unique ID A-00058111 - Len Stone Photograph Collection) | | | | | | | | |
| Image year | 1956 | Image by | | Image copyright holder | City of Sydney | | | |



| IMAGES – 1 per page | | | | | | | |
|---------------------|-----------------|--------------------|--|---------------------------|---------------------------|--|--|
| Image caption | Dining at Amade | o's Spanish Fiesta | | | | | |
| Image year | 1972 | Image by | | Image copyright holder | Fairfax Media Archives | | |




| IMAGES – 1 per page | | | | | | | | |
|---------------------|--|----------|---------------|---------------------------|---------------|--|--|--|
| Image caption | ge caption Representations of John Howard and Paul Keating on the façade of 85-87 Oxford Street during a Lesbian and Gay Mardi Gras in the first half of the 1990s (City of Sydney Archives Unique ID A-00070405 – C Moore Hardy photographic collection). | | | | | | | |
| Image year | 1992-1994 | Image by | C Moore Hardy | Image copyright holder | C Moore Hardy | | | |




| IMAGES – 1 per page | | | | | | | | |
|---|------|----------|--|---------------------------|--|--|--|--|
| Image caption Facades of 85-91 Oxford Street (https://concreteplayground.com/sydney/food-drink/oxford- streets-beloved-midnight-shift-will-reopen-with-a-big-party-next-month) | | | | | | | | |
| Image year | 2018 | Image by | | Image copyright holder | | | | |




| IMAGES – 1 per page | | | | | | | | |
|---------------------|-----------------|------------------|-----------|---------------------------|----------------|--|--|--|
| Image caption | Facades of 85-9 | 1 Oxford Street. | | | | | | |
| Image year | 2023 | Image by | Roy Lumby | Image copyright holder | TKD Architects | | | |



| IMAGES – 1 per page | | | | | | | | |
|---|------|----------|-----------|---------------------------|------------------------------------|--|--|--|
| Image caption Decorative detailing on the first floor façade of 85-87 Oxford Street includes geometric cemer elements and glazed ceramic tiles. | | | | | | | | |
| Image year | 2023 | Image by | Roy Lumby | Image copyright holder | Tanner Kibble Denton Architects | | | |



| IMAGES – 1 per page | | | | | | |
|---------------------|--|----------|-----------|---------------------------|------------------------------------|--|
| Image caption | Aption Decorative detailing on the first floor section of 989-91 Oxford Street's façade includes classically derived mouldings, coursed lines in the wall surfaces and panels of plain and embellished glazed ceramic tiles. | | | | | |
| Image year | 2023 | Image by | Roy Lumby | Image copyright holder | Tanner Kibble Denton Architects | |



| IMAGES – 1 per page | | | | | | |
|---------------------|--|----------|-----------|---------------------------|------------------------------------|--|
| Image caption | caption Shopfronts of 85-91 Oxford Street. | | | | | |
| Image year | 2023 | Image by | Roy Lumby | Image copyright holder | Tanner Kibble Denton Architects | |



| IMAGES – 1 per page | | | | | |
|---------------------|----------------------------------|----------|-----------|---------------------------|----------------|
| Image caption | Shopfront of 85-87 Oxford Street | | | | |
| Image year | 2023 | Image by | Roy Lumby | Image copyright holder | TKD Architects |



| IMAGES – 1 per page | | | | | | |
|---------------------|--|----------|-----------|---------------------------|----------------|--|
| Image caption | Rear elevation of 85-91 Oxford Street looking east from the intersection of Riley Street and Arnold Place. | | | | | |
| Image year | 2023 | Image by | Roy Lumby | Image copyright holder | TKD Architects | |



| IMAGES – 1 per page | | | | | | | |
|---------------------|--|----------|-----------|---------------------------|------------------------------------|--|--|
| Image caption | tion Looking north-west along Arnold Place to the rear of 85-91 Oxford Street. | | | | | | |
| Image year | 2023 | Image by | Roy Lumby | Image copyright holder | Tanner Kibble Denton Architects | | |

